

159.168
PESSOAS FERIDAS
EM ACIDENTES DE
TRÂNSITO
(2010-1014)

5.943 MORTES EM ACIDENTES FATAIS (2010-1014)



ACIDENTES DE TRÂNSITO COM VÍTIMAS (2010-2014)

Acidentes

0 2.5

5

7.5 km

Fonts: CET/PMSP 2015 Base Cartografica: MDC/SMDU; Emplasa 2007 Elaborado por: Mobil. ab PMSP 2016



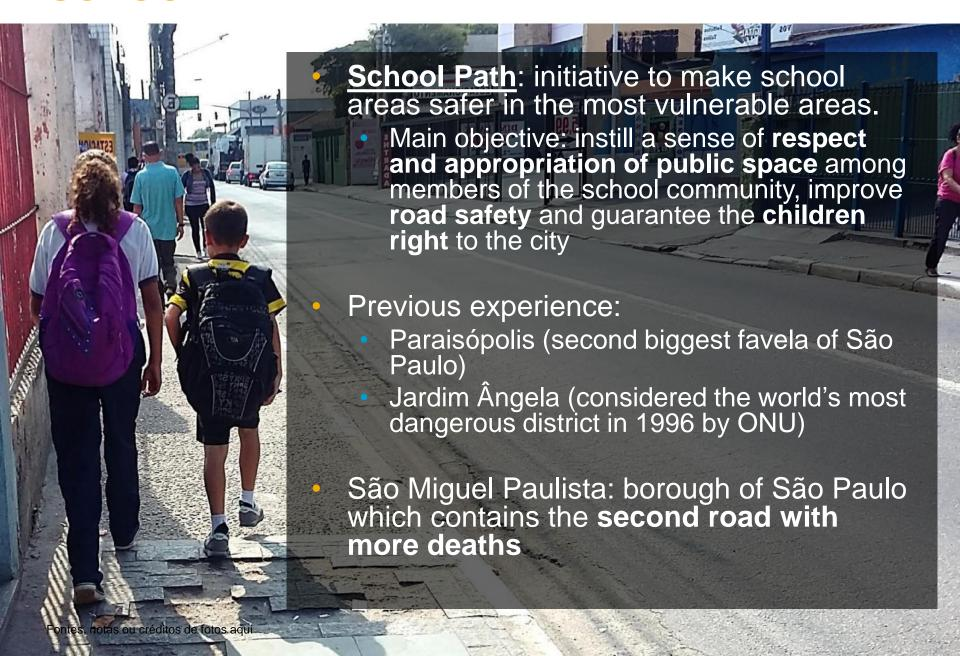
WORK IN SÃO MIGUEL PAULISTA

- Zone 40 in São Miguel Paulista → urban redesign project
- Origin/Destination survey: define how students of three schools in the borough move, measure their perceptions and their routines
- Analysis the collected data
 - profiles and behavior habits
 - points perceived as conflicting in the path of schools.

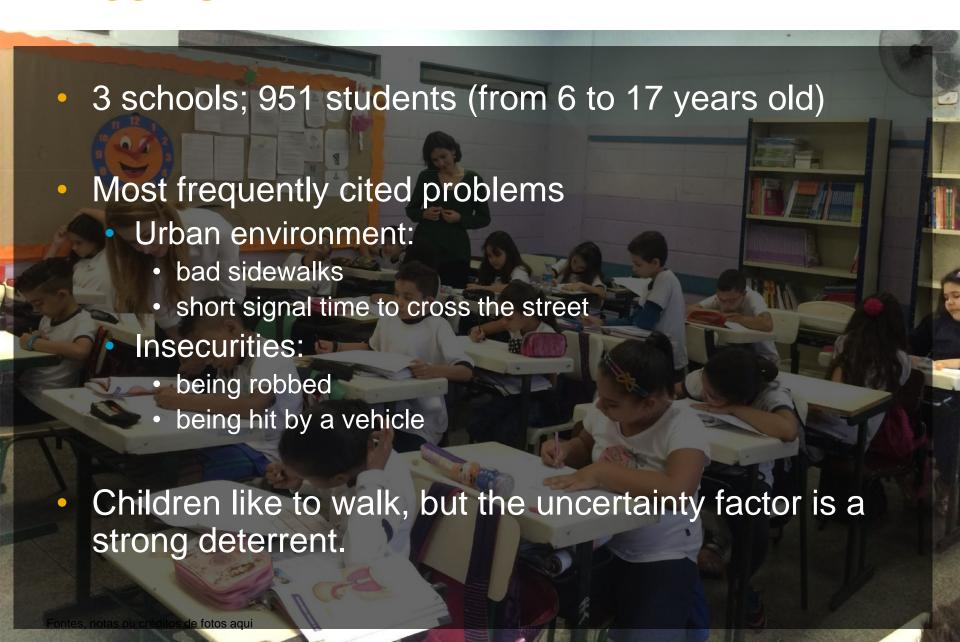
MOBILITY IN SCHOOLS

- Schools are part of children's and teenagers' everyday life
- The path to school impacts the perceptions of children: walking, experiencing, sensations → activities that can educate and help in child formation
- Urban environment and perception of citizens: defining factors of the daily displacement
 - Ex: parents prefer to pay for motor vehicles for their children, because of the perception of insecurity (heavy traffic, narrow and poor sidewalks, dark and poorly lit streets, high levels of violence)
- Children are a quality parameter of urban life

SCHOOL PATH



RESULTS




NEXT STEPS









Thank you!

Daniely VottoUrban Governance Manager

daniely.votto@wri.org

